

Welcome

Thank you for visiting today

What is the Local Plan

Our Local Plan shapes future growth and development of Chelmsford City Council's area. It sets out a positive vision, identifies where and how new development should take place in the future as well as areas and land uses that will be protected.

Why are we reviewing the adopted Chelmsford Local Plan?

We adopted our current Local Plan in May 2020, and good progress is being made with implementing it.

We need to review the plan at least every five years to make sure it remains up to date and meets the changing needs for development growth to 2041.

This consultation is called the Preferred Options. It is the second of three stages of consultation towards updating the adopted Local Plan and has been prepared following the Issues and Options public consultation in 2022. It is your opportunity to feed into the review process and help to shape the plan and the future of your area.

Government requirements mean that we must provide more homes but our aim is to get the right type of development in the right places to meet the growing needs of local people and businesses, while protecting our environment.

If the Local Plan becomes out of date, the Council could have very little influence over the location of new development and supporting infrastructure. Sites could be promoted for development in locations that the Council and its communities want to protect, and which are not considered sustainable.

What is included in the consultation?

We want to make sure we cover the right issues and that all the suitable options for accommodating change are considered. The Preferred Options document is a full draft local plan, and includes the following key changes to the adopted Local Plan:

- Updated draft Strategic Priorities
- New draft Vision
- The amount of future development needed, including for homes and jobs
- Draft Spatial Strategy, including new site allocations, for accommodating this future development to 2041 and beyond
- Reviewed planning policies.

Many parts of the adopted Local Plan and its policies are still up to date and generally performing well, so they require no or only partial changes. Some changes and new policies are needed to reflect the latest national planning policy requirements, the Council's new ambitions and aspirations, and new development growth to 2041 and beyond.

The Local Plan is still evolving and no firm decisions have been made at this stage. However, we will not be reopening the debate on development sites which have already been allocated in the adopted Local Plan.





Preferred Options – Background and Challenges

Chelmsford is already an attractive place, comprising the City of Chelmsford, the town of South Woodham Ferrers, numerous villages within attractive countryside and a rich and diverse natural and historic environment. The growth that has taken place, over past 25 years, has helped shape Chelmsford into the successful place it is now.

Vital new infrastructure has been delivered alongside new homes, jobs, shops and leisure opportunities. Chelmsford's economy shows strengths across many sectors, but especially finance, health and education.

Taking into account the projected population increase, we are determined to ensure that future growth continues to take place in a sustainable way. This will bring further improvements to the quality of life for residents and much needed new community and transport infrastructure whilst at the same time protecting and enhancing the natural and historic environment.

The Local Plan will be forward looking, shaping the sustainable planning of Chelmsford's development and infrastructure needs not just in the foreseeable future but also providing a longer-term framework.

Previous consultation

We consulted on the first stage of reviewing the Local Plan, called the Issues and Options, from August to October 2022.

A total of 1,178 responses were received from 711 people or organisations, along with a petition. Responses came from a wide variety of groups and individuals including residents, developers, landowners and their agents, businesses and statutory bodies such as other Local Authorities and Parish/Town Councils.

We have published a document setting out a review of the consultation activity, a summary of the representations we received, and how these comments have been used to develop the Preferred Options document that we are consulting on now.

You can read this 'You said, We Did' feedback report on our website at www.chelmsford.gov.uk/lp-review.

All the comments received can also be viewed on the Council's planning policy consultation portal at www.chelmsford.gov.uk/planningpolicyconsult.

Challenges

Population – is predicted to increase by 11.5% to 202,300 by 2041. Demographic changes will shape the type and size of accommodation necessary over the Local Plan period.

Economy – 12.5% growth in jobs is anticipated by 2041. Due to its location and high education standards, Chelmsford is expected to accommodate a major share of the forecast new employment growth. Significant additional land for employment is proposed through the Local Plan.

Transport – Chelmsford occupies a key place on the regional road and rail network. New development can generate additional service provision and transport investment, through direct provision of facilities and/or financial contributions from developers.

Environment – Chelmsford enjoys a high quality environment including recreational space, parks, gardens, nature reserves and the designated Green Wedge – and over 1,000 Listed Buildings. Development proposals need to balance the needs of development with the preservation and enhancement of natural and historic assets.

Housing – The Council has declared a housing crisis, with many individuals and families in temporary or unsuitable accommodation, an often expensive private rented sector, and an overall limited supply of affordable housing. The Local Plan can help to address this through housing allocations, setting an appropriate mix of homes, and working with housing partners.

Climate change – A climate and ecological emergency was declared in 2019 to tackle the consequences of climate change and reduce our impact on the planet. Closer to home, the Local Plan can set requirements for zero carbon development, boost active and sustainable travel, require expansion of natural habitats, and improve water efficiency and flood risk management.

Communities – health inequalities and wellbeing opportunities can be tackled through the Local Plan by providing the conditions for stronger and more-connected communities.





What has been considered

The Spatial Strategy, setting out where new development should be located, takes the following as a starting point:

Strategic Priorities + Vision + Spatial Principles + Settlement Hierarchy

Our Strategic Priorities

Our Strategic Priorities are the key priorities which set the overall policy direction for the Local Plan.

Priorities for climate	Priorities for growth	Priorities for place
1. Addressing the Climate and Ecological Emergency	4. Ensuring sustainable patterns of development and protecting the Green Belt	7. Creating well designed and attractive places, and promoting the health and social wellbeing of communities
2. Promoting smart, active travel and sustainable transport	5. Meeting the needs for new homes	8. Delivering new and improved strategic and local infrastructure
3. Protecting and enhancing the natural and historic environment, and support an increase in biodiversity and ecological networks	6. Fostering growth and investment and providing new jobs	9. Encouraging resilience in retail, leisure, commercial and cultural development

The proposed updated Vision

Guiding Chelmsford's growth towards a greener, fairer and more connected community

The Local Plan Vision is a high-level guiding statement that sets out what is important for a place and how change will be managed in the future. It is a core part of a Local Plan and all the policies in the Plan will together deliver the Vision. We have reviewed the Local Plan Vision to reflect the new local priorities within the Council's Corporate Plan - Our Chelmsford, Our Plan. We have also considered other national and local priorities and Chelmsford's challenges and opportunities. It has also been simplified, shortened and purposefully aligned to the Corporate Plan, to make it easier to use.

Spatial Principles

The Spatial Principles will ensure that the Local Plan focuses growth in the most sustainable locations.

- a) Locate development at well-connected and sustainable locations
- b) Protect the Green Belt from inappropriate development
- c) Promote the use of suitable previously developed land for development
- d) Continue the renewal and enhance the vitality of Chelmsford City Centre and its Urban Area
- e) Focus development at the higher order settlements outside the Green Belt and respect the development pattern and hierarchy of other settlements
- f) Respect the character and appearance of landscapes and the built environment, and preserve or enhance the historic and natural environment and biodiversity
- g) Locate development to avoid or manage flood risk and reduce carbon emissions
- h) Ensure development is served by necessary infrastructure and encourage innovation
- i) Locate development to utilise existing and planned infrastructure effectively
- j) Ensure development is deliverable.

Settlement Hierarchy

Another factor for developing the Spatial Strategy and choosing areas for growth is the Settlement Hierarchy, which ranks towns and villages according to their size, function, characteristics and sustainability.





How much growth are we planning for?

The adopted Local Plan has allocated sites for development which are now coming forward, with Masterplans being approved and planning applications decided or in progress.

We need to work out how many more houses to plan for until 2041 using a formula set by the Government, called the standard method.

Housing requirement for Plan period	22,567 homes
Completions 2022-23	822
Adopted Local Plan allocations	12,677
Sites with planning permission	3,745
Windfall allowance (2026-2041)	1,461
New allocations needed	3,862

The Local Plan also plans to meet future employment needs by providing additional employment allocations.

Employment requirement for Plan period	162,646 sqm
Adopted Local Plan allocations	55,000 sqm
New allocations needed	107,646 sqm

New housing development, in particular, will be required to provide supporting infrastructure, services and facilities including for:

- Transport improvements including the New Beaulieu Park Rail Station, Chelmsford North East Bypass, Army and Navy junction improvements, and sustainable travel routes
- Community buildings, schools, healthcare, wellbeing measures, sports and cultural facilities
- Green infrastructure including new Country Parks, open space, green/blue networks, biodiversity and public realm improvements
- Preservation and enhancement of historic assets
- Flood risk management and utility infrastructure

New development allocations will be focused on three growth areas of Central and Urban Chelmsford, North Chelmsford and South and East Chelmsford. This distribution of growth is shown on the Key Diagram.



Discounted locations for development

Areas have been discounted as follows:

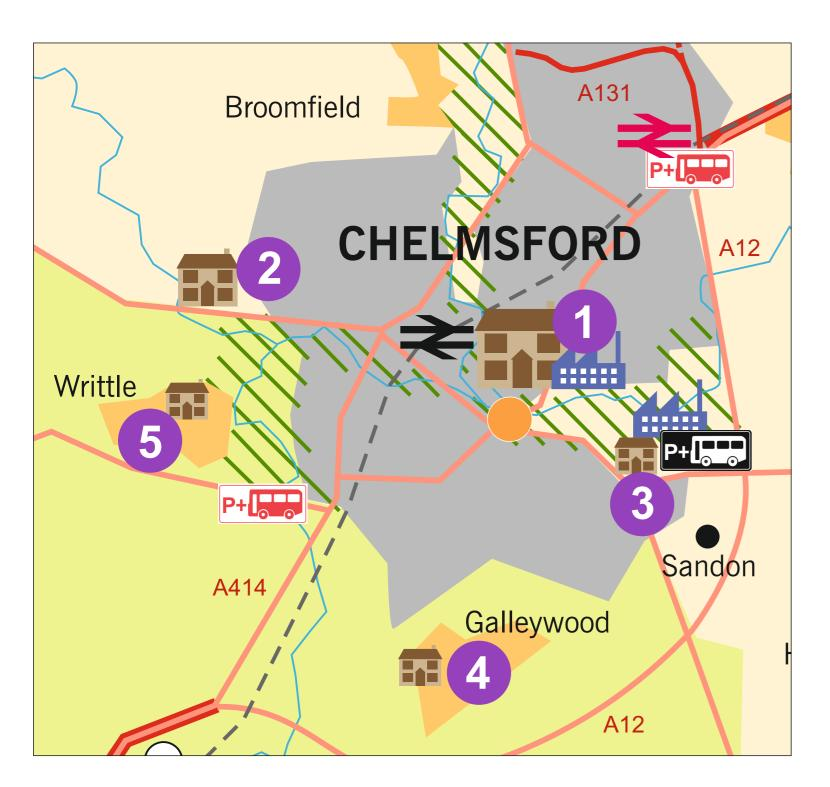
- The Green Belt, a national designation to prevent encroachment of urban growth into undeveloped areas. This covers almost 34% of the land in the south and west of Chelmsford, shaded in green on the Key Diagram
- The Green Wedge, a key local landscape designation of a green network which prevents urban sprawl and provides for wildlife and nature conservation, flood storage and active travel routes. This covers the river valleys where they pass into Chelmsford's urban area, shaded in hatched green on the Key Diagram
- Areas with known severe constraints/capacities including highways and education
- Areas where no land was being promoted through the Call for Sites exercise
- Areas which did not appear in the Issues and Options consultation document (for housing development).

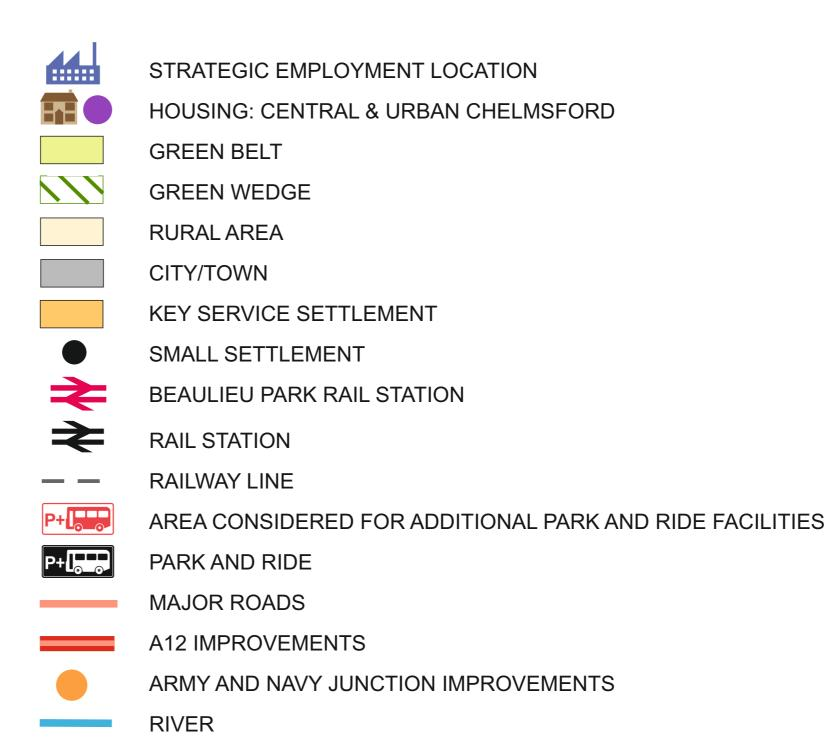




Growth Area 1 — Central and Urban Chelmsford

Development in this area will deliver a number of benefits including green infrastructure and city greening, enhanced bus services, and opportunities to maximise walking and cycling into the City Centre. Previously developed land in the City Centre will be used to strengthen and expand the City as a major residential and employment centre.






Growth Area 1 – Central and Urban Chelmsford			
Development Allocations		Total Homes	Employment Floorspace
1	Previously developed sites in Chelmsford Urban Area New sites: Meadows Shopping Centre/Surface Car Park Former Kay Metzeler, Brook Street Land between Hoffmanns Way and Brook Street Granary Car Park, Victoria Road Coval Lane Car Park Glebe Road Car Park	2,765	4,000sqm Use Class E(g)(i-ii)
2	West Chelmsford	880 plus 5 Travelling Showpeople Plots	
3a	East of Chelmsford - Manor Farm	360	
3b	East of Chelmsford - Land North of Maldon Road		5,000sqm Office/Business Park
3c	East of Chelmsford - Land South of Maldon Road	109	
3d	East of Chelmsford - Land North of Maldon Road	65	
4	Land North of Galleywood Reservoir	24	
5 Land surrounding Telephone Exchange, Ongar Road, Writtle		25	
Area	a Total	4,228	9,000sqm

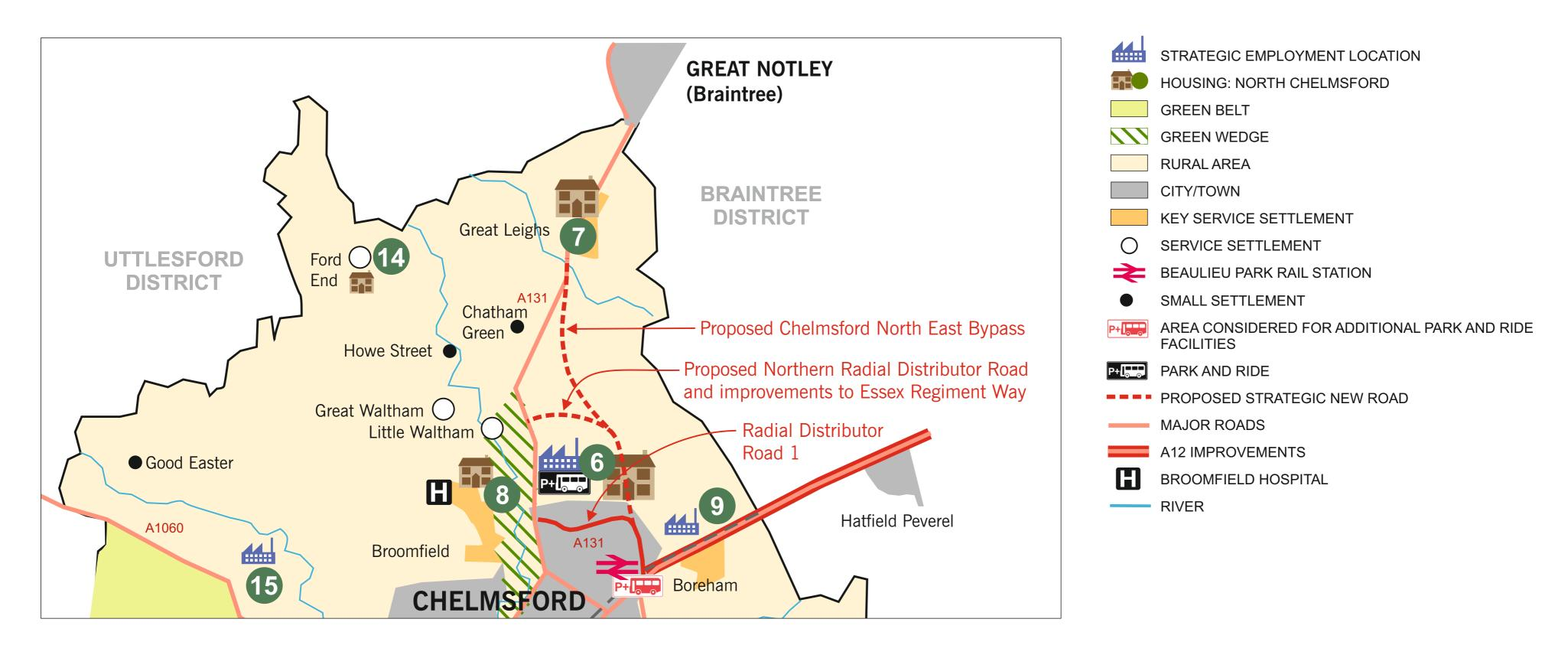
New supporting infrastructure in Growth Area 1 Primary school Four early years and childcare nurseries Two new special schools Country park Access to Sandford Mill and a visitor centre Financial contributions to provision of education, community facilities, healthcare, sports and recreation facilities, sustainable transport, local mobility hub and road network enhancements





Growth Area 2 – North Chelmsford

Development in this area will deliver a substantial number of new homes and employment over the Local Plan period, underpinned by a comprehensive package of new infrastructure including new schools, early years and childcare provision, green infrastructure and neighbourhood centres. Significant growth is proposed to Chelmsford Garden Community, along with extensions to two employment sites, and two small village allocations.



Grov	vth Area 2 – North Chelmsford		
Deve	lopment Allocations	Total Homes	New Employment Floorspace
6	North East Chelmsford (Chelmsford Garden Community)	6,250, plus 10 Traveller Pitches and 10 Travelling Showpeople Plots	56,946sqm Office/Business Park
7a	Great Leighs - Land at Moulsham Hall	750, plus 5 Travelling Showpeople Plots	
7b	Great Leighs - Land East of London Road	190	
7c	Great Leighs - Land North and South of Banters Lane	100	
8	North of Broomfield	512	
9a	New Site: Waltham Road Employment Area		3,500sqm B2/B8
14a	New Site: Land west of Back Lane, Ford End	20	
14b	New Site: Land south of Ford End Primary School, Ford End	20	
15	New Site: Little Boyton Hall Farm Rural Employment Area		6,000sqm B2/B8
Area	Total	7,842	66,446sqm

New supporting infrastructure in Growth Area 2

Transport including Phase 1 of Chelmsford North East Bypass, Northern Radial Distributor Road, bus infrastructure

Six village/neighbourhood centres

Secondary school

Five primary schools

Seven early years and childcare nurseries

Country park

Financial contributions to Beaulieu Park Railway Station, provision of education and community facilities, healthcare, sports and recreation facilities, sustainable transport and road network enhancements

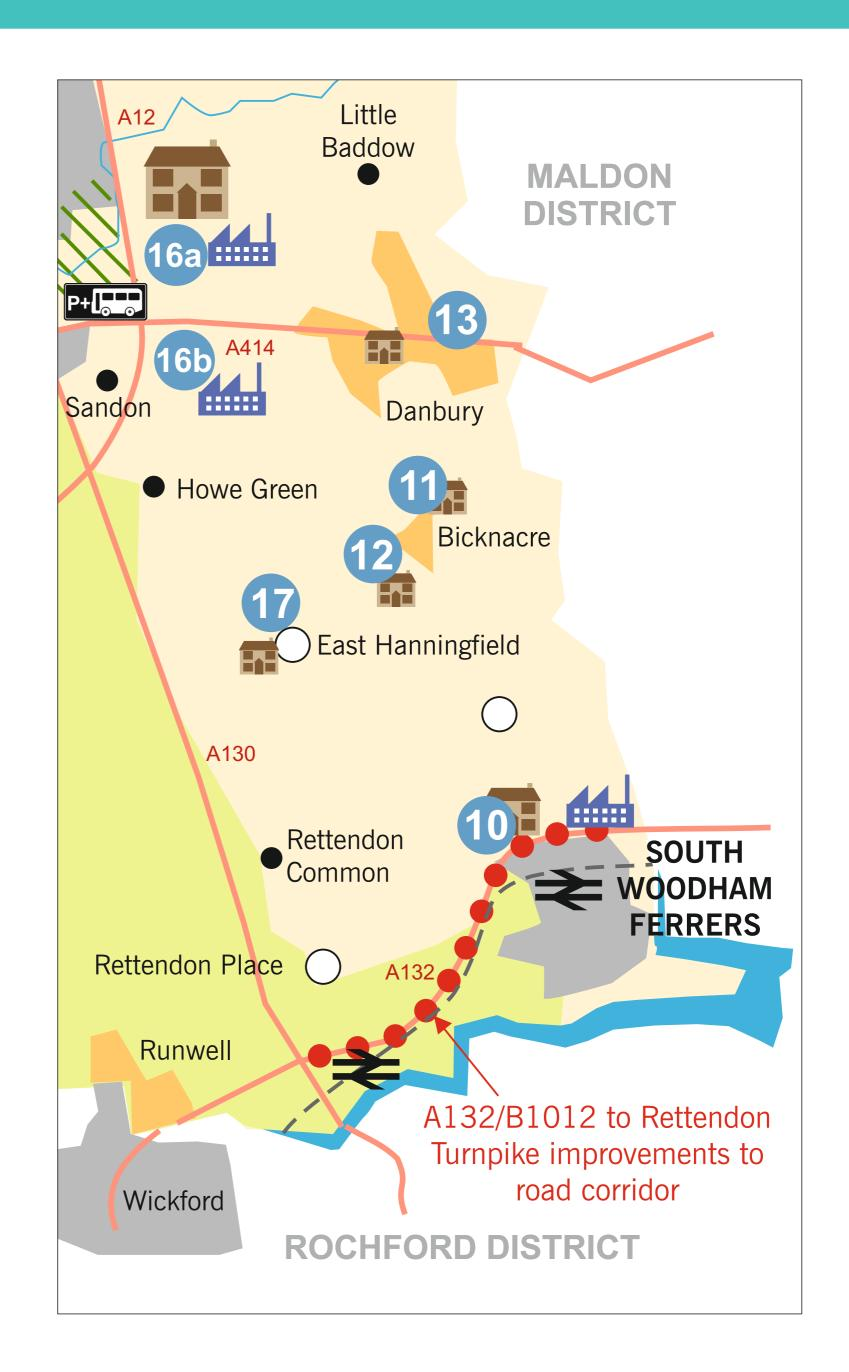




Growth Area 3 – South and East Chelmsford

Proposals include a high quality and comprehensively planned new Garden Community to the East of Chelmsford at Hammonds Farm, with a wide range of supporting uses. Also proposed is a strategic employment site, along with four smaller village allocations to contribute towards supporting existing village facilities and services.





Growth Area 3 – South and East Chelmsford		
Development Allocations	Total Homes	New Employment Floorspace
16a New Site: East Chelmsford Garden Community (Hammonds Farm)	3,000 (plus 1,500 homes post 2041), plus 20 Traveller Pitches	43,000sqm Business Space
16b New Site: Land adjacent to A12 Junction 18		43,000sqm Business Space
10 North of South Woodham Ferrers	1,220, plus 5 Travelling Showpeople Plots	1,200sqm Business Space
11a South of Bicknacre	42	
11b New Site: Land at Kingsgate, Bicknacre	20	
11c New Site: Land west of Barbrook Way, Bicknacre	20	
12 St Giles, Bicknacre	32	
13 Danbury	100	
17a New Site: Land north of Abbey Fields, East Hanningfield	15	
17b New Site: Land east of Highfields Mead, East Hanningfield	20	
Area Total	4,469	87,200sqm

New supporting infrastructure in Growth Area 3

Secondary school, up to four primary schools and eight early years and childcare nurseries

Neighbourhood centres

Transport including Bus Based Rapid Transit infrastructure, safe multi-user access routes, and capacity improvements to A132

Country park

Financial contributions to provision of education and community facilities, healthcare, sports and recreation facilities, sustainable transport and road network enhancements





New Sites in Chelmsford City Centre and Urban Area

We are proposing to allocate some additional sites in Chelmsford City Centre.

Using previously developed – or brownfield – land will help to strengthen the City as a major residential centre to build on its past success and continue its regeneration. It will also reduce the amount of greenfield land we need to allocate.

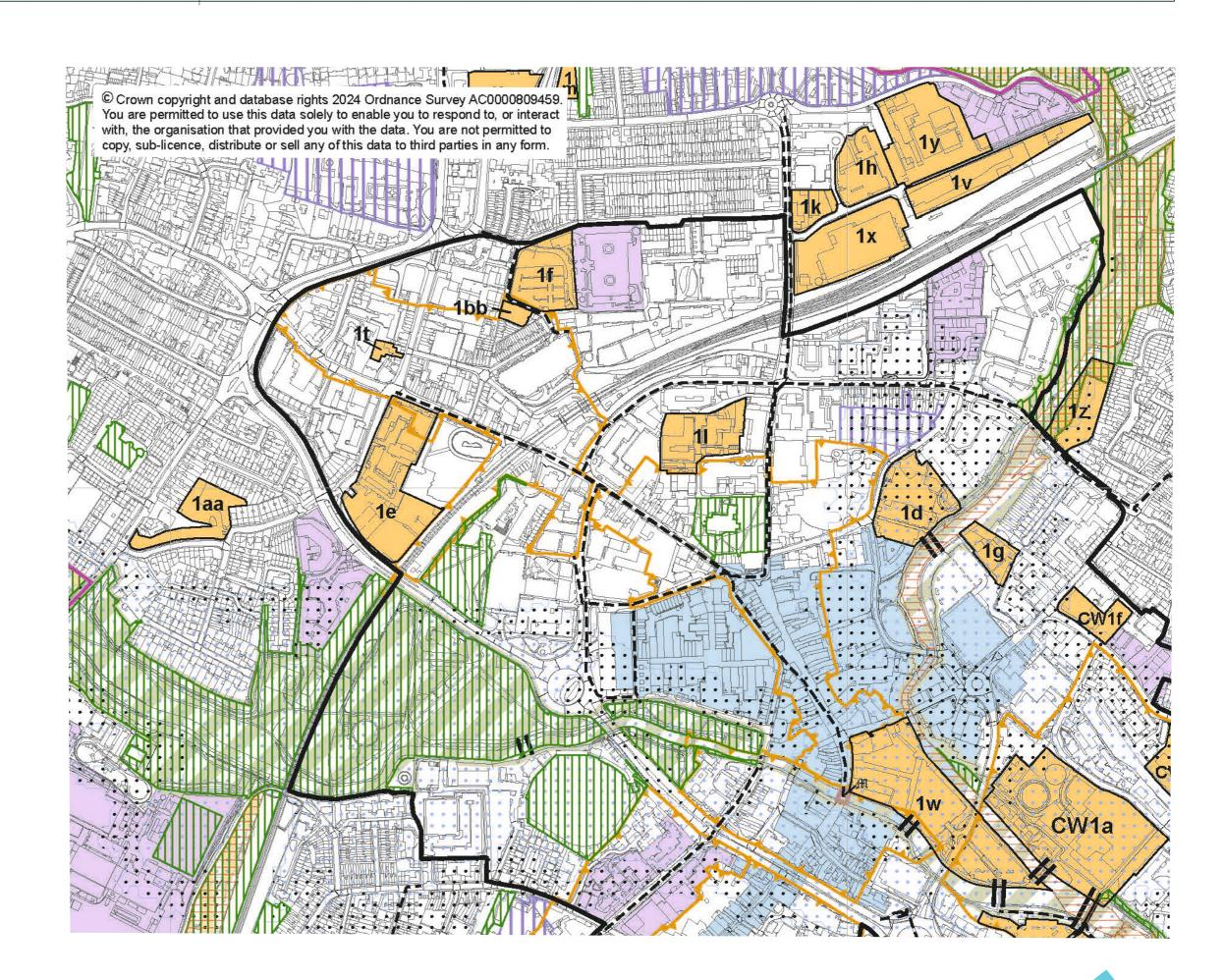
New proposed site allocations will provide around 2,765 new homes including affordable homes.

Site	Proposal	Supporting Infrastructure
1w Meadows Shopping Centre and Meadows Surface Car Park	Around 350 homes	Enhanced pedestrian and cycle routes Local mobility hub Improved access to waterways On-site open space
1x Former Kay Metzeler Premises, Brook Street	Around 185 homes	Play area with equipment Pedestrian and cycle connections Preserve nearby listed buildings Public realm improvements
1y Land between Hoffmans Way and Brook Street	Around 100 homes	Play area with equipment Pedestrian and cycle connections Preserve nearby listed buildings Public realm improvements
1z Granary Car Park, Victoria Road	Around 60 homes	Links to pedestrian/cycle network Preserve nearby listed buildings Retain natural landscaping and setting Make good use of the waterside location
1aa Coval Lane Car Park	Around 40 homes	Retain natural landscaping Provide sustainable drainage and flood risk management
1bb Glebe Road Car Park	12 homes	Conserve the setting of nearby listed buildings

There are 20 allocated sites in the City Centre being brought forward from the adopted Local Plan, including some where numbers have been slightly increased.

Sites in the Urban Area will also be brought forward, as they have already been allocated in the adopted Local Plan. These are at:

- West Chelmsford
- East of Chelmsford
- Galleywood
- Writtle







New Proposed Garden Community

16a - East Chelmsford Garden Community (Hammonds Farm)

We are proposing to allocate land for a new East Chelmsford Garden Community. This is centred on Hammonds Farm, to the east of the A12 and north of the A414 Maldon Road.

New homes including affordable	3,000 (plus 1,500 homes post 2041), and 20 Traveller Pitches
New employment floorspace	43,000sqm
Supporting infrastructure	Country Park and significant new multi-functional green infrastructure and landscape
	Mixed use centres for food and other shopping, community uses, healthcare provision
	All through school, potential sixth form centre, three primary schools, six early years and childcare nurseries
	New access junction from A414 (shared with 16b); pedestrian and cycle connections; mobility hubs and bus transport; safe pedestrian/cycle access routes under and over the A12, including to Park and Ride site, and Beaulieu Park Rail Station
Historic and natural	Preserve the Conservation Areas and listed buildings
environment	Protect and retain the protected lanes and reinstate historic landscape features
	Conserve Local Wildlife Sites, Nature Reserves, ancient woodlands and SSSI
	Provide sustainable drainage and flood risk management
	Provide a minimum of 20% biodiversity net gain

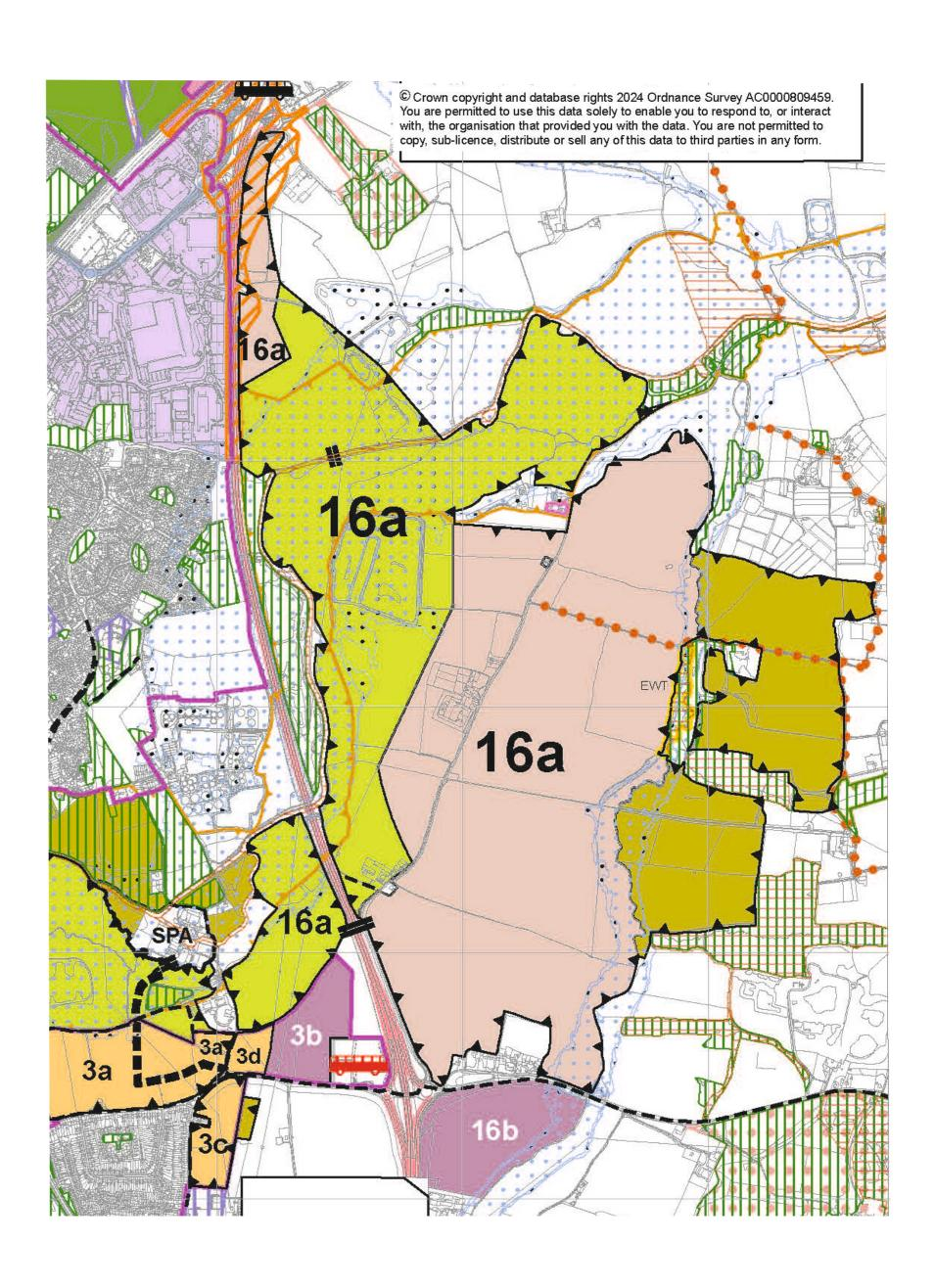
High quality garden community development will be provided through Garden City Principles. These include:

- community and stakeholder involvement in design and delivery with long-term governance and stewardship arrangements
- meeting the housing needs of all local people
- providing integrated and sustainable transport systems

16b – Land adjacent to A12 Junction 18 – Employment Area

We are also proposing to allocate a separate area of land for new employment uses adjacent to Junction 8 of the A12, south of the A414.

New employment floorspace	43,000sqm for mixed employment types
Supporting infrastructure	New access junction from A414 (shared with 16a) plus multi-user crossings Safe pedestrian/cycle access connections including to Park and Ride site, Hammonds Farm, bus stops and Danbury
Historic and natural environment	Preserve Danbury Conservation Area Retain boundary trees, plant new trees and extensive landscape buffers



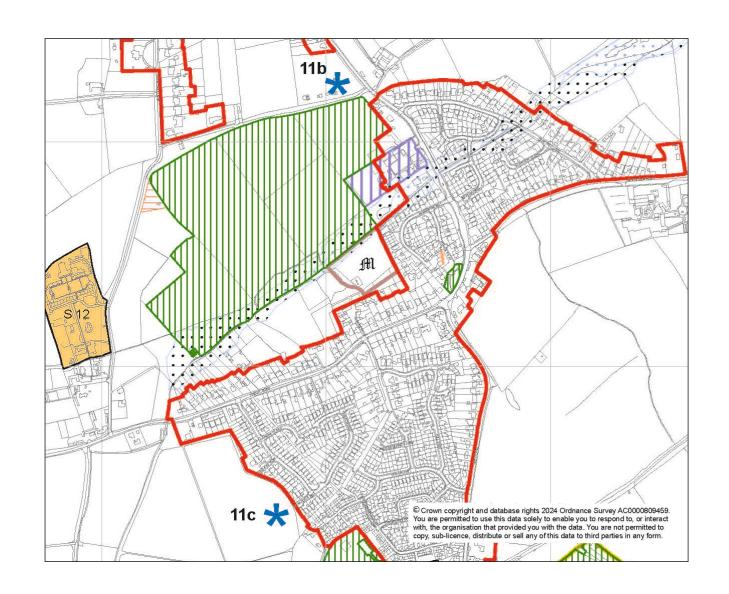


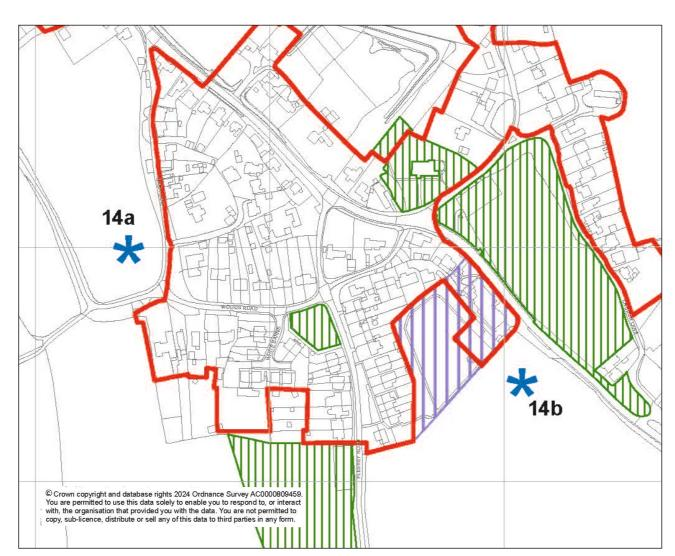


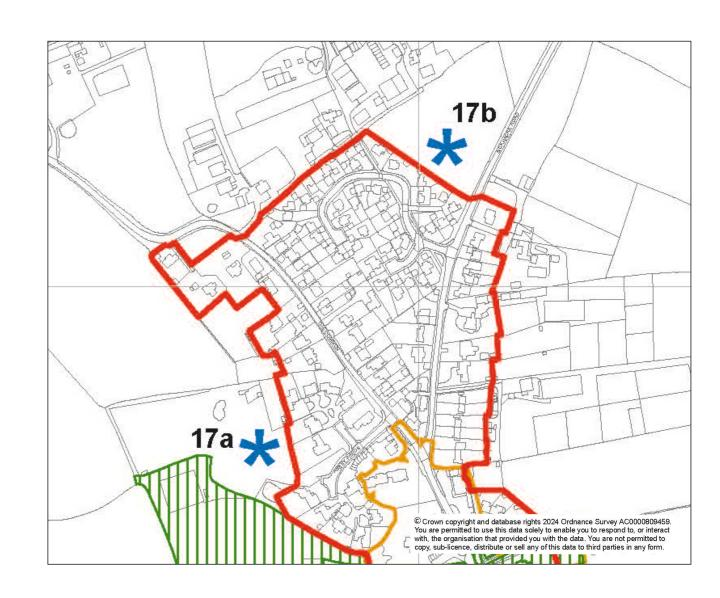
Proposals for Villages

Limited development is proposed in some villages including Bicknacre, Ford End, East Hanningfield, Boreham and Boyton Cross.

We aim to address the Government's requirement to allocate some smaller sites which can be built earlier in the Local Plan period and give smaller development companies the opportunity to build locally. Bicknacre, Ford End and East Hanningfield have primary schools and community facilities, making them suitable for small scale development, which will include affordable homes.

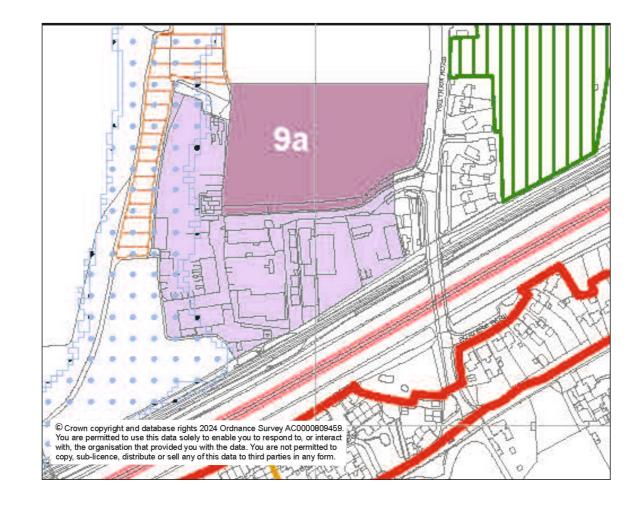


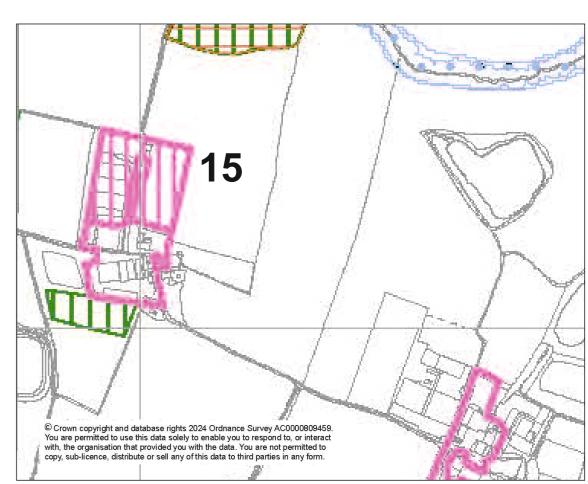




Village	Site	Proposal
Bicknacre	11b Land at Kingsgate, Bicknacre Road	Around 20 homes
	11c Land West of Barbrook Way	Around 20 homes
Ford End	14a Land West of Back Lane	Around 20 homes
	14b Land South of Ford End Primary School	Around 20 homes
East Hanningfield	17a Land North of Abbey Fields	Around 15 homes
	17b Land East of Highfields Mead	Around 20 homes

We also propose to expand two employment sites at Little Boyton Hall Farm, Boyton Cross and Waltham Road, Boreham. Expansion of these well-established employment sites will provide rural employment opportunities and support the sustainable growth and expansion of business in rural areas.





Site	Proposal
9a Waltham Road Employment Area, Boreham	3,500sqm B2/B8 use (general industrial, and storage and distribution)
15 Little Boyton Hall Farm Rural Employment Area, Boyton Cross	6,000sqm B2/B8 use (general industrial, and storage and distribution)





What else is in the Local Plan?

We use the Local Plan policies to deliver the Strategic Priorities (what we want to achieve overall) and the Spatial Strategy (locations for growth). The different types of policies are set out below.

Strategic Policies	High level policies including for climate change, social inclusion, the natural environment, infrastructure, and housing requirements
NEW	Proposed new Strategic Policies: Health and Wellbeing, Creating Successful Places, Connectivity and Travel, Future of Chelmsford City Centre
Site Policies	Covering the amount of development, design guidance, and infrastructure that must be provided
Development Management Policies	All planning applications are considered against these policies to make sure they provide what is needed and protect what is important
NEW	Proposed new Development Management Policy: Net Zero Carbon Development (In Operation)
Special Policy Areas	For Broomfield Hospital, Chelmsford City Racecourse, Hanningfield Reservoir, RHS Hyde Hall Gardens, Sandford Mill, ARU Writtle
Development Standards	For all new residential development including privacy, open space, and recycling and waste guidance
Policies Map	All the proposals shown on a map

Other consultations: Integrated Impact Assessment (IIA)

The Local Plan is subject to an ongoing process of assessing its proposals against a sustainability framework. This covers the potential environmental, social, economic and health performance of the Local Plan and any reasonable alternative approaches.

Other consultations: Neighbourhood Plans

Neighbourhood Plans have been developed by Broomfield and Danbury Parish Councils, and cover a wide range of issues such as landscape, transport, recreation, heritage, building design, and business. When they are adopted, both Neighbourhood Plans will become part of the Local Plan and will be used for planning decision making.

Both Neighbourhood Plans are proposing to allocate land for development as follows:

Broomfield	Community-led housing at Saxon Way with open space and a potential GP surgery A community facility for non-residential day facilities and local/informal green space at Broomfield Place You can find out more at: www.chelmsford.gov.uk/broomfieldplan
Danbury	Around 93 homes across five sites at Sandpit Field (around 10 homes) Tyndales Farm West (around 65 homes) South of Jubilee Rise (around 2 homes) Woodhill Road (around 14 homes) Mayes Lane (around 2 homes) You can find out more at: www.chelmsford.gov.uk/danburyplan





Have your say

Find out more

View the consultation documents on:

- our specially designed consultation portal www.chelmsford.gov.uk/planningpolicyconsult
- on our website www.chelmsford.gov.uk/lp-review

The consultation documents are:

- Preferred Options Consultation Document 2024
- Integrated Impact Assessment (IIA) of the Review of the Adopted Local Plan: Preferred Options 2024

Visit one of our exhibitions

Thursday 16 May	Council Chamber, Civic Centre	6pm – 8pm
Friday 17 May	Council Chamber, Civic Centre	1pm – 3pm
Saturday 18 May	Council Chamber, Civic Centre	10am - 12noon
Monday 20 May to Friday 24 May	High Chelmer Shopping Centre (unstaffed)	7am – 6.30pm
Thursday 30 May Friday 31 May Monday 3 June to Friday 7 June Monday 10 June Tuesday 11 June	South Woodham Town Council, Champions Manor Hall, Hullbridge Road, SWF (unstaffed)	9am – 4pm
Thursday 13 June	Council Chamber, Civic Centre	6pm – 8pm
Friday 14 June	Council Chamber, Civic Centre	1pm – 3pm
Saturday 15 June *	Council Chamber, Civic Centre	10am - 12noon

^{*} with British Sign Language interpreter available

How to comment

Making your comments through the consultation portal allows you to download the consultation documents and sign up for alerts to future consultation events.

You can also make comments:

By email to **planning.policy@chelmsford.gov.uk**By post to Spatial Planning Services, Chelmsford City
Council, Civic Centre, Duke Street, Chelmsford,
CM1 1JE.

The consultation on the Preferred Options documents runs for six weeks from 10am on Wednesday 8 May to 4pm on Wednesday 19 June 2024.

What happens next

We will consider all the comments received alongside further studies, the findings of the IIA and national planning policy to finalise the Pre-Submission Local Plan, for public consultation in early 2025.

